


Orienteering Event Safety Plan Sophie's Flat

Wickenburg, Arizona




Event Director		Cell:		
Cell Reception				
Emergency Medical Service	Ambulance Police Fire Search	911 (reception is spotty and unreliable) Cell coverage maps indicate 1 to 3 bar reception possible 0.3 miles southeast of trailhead on Blue Tank Road. Also at spotty locations along Constellation Road		
For Responders	Event Location - Registr	Event Location - Registration Table		
	Sophie Flat Trailhead, Wickenburg, Arizona			
Event Location (UTM)	3764148, 343497.2			
Event Location (Lat/Long)	34.006289, -112.694742 34°00'22.6"N 112°41'41.1"W			
Event Location (Directions)	 From Wickenburg, Arizona, Travel east on Constellation Road for approximately 3.1 miles to Blue Tank Road. Turn left onto Blue Tank Road and travel approximately 1.4 miles to the trailhead. 			
Contacts				
Local Emergency Room Hospital	Wickenburg Community Hospital (928) 684-5421 520 Rose Lane, Wickenburg Arizona 85390	Approximately 7 miles Directions: see Attachment 1		
Park Ranger	BLM Hassayampa Fleld Office (623) 580-5500 - non emergency Blue Tank Road Wickenburg, AZ 85390			
Police Department	Wickenburg Police Department (928)-684-5411 - non emergency 155 N. Tegner Street, Suite C Wickenburg, Arizona 85390			
Fire Department	Wickenburg Fire Department (928) 684-7702 - non emergency 734 W. Wickenburg Way, Wickenburg, AZ 85390			



Orienteering Event Safety Plan

Sophie's Flat Wickenburg, Arizona

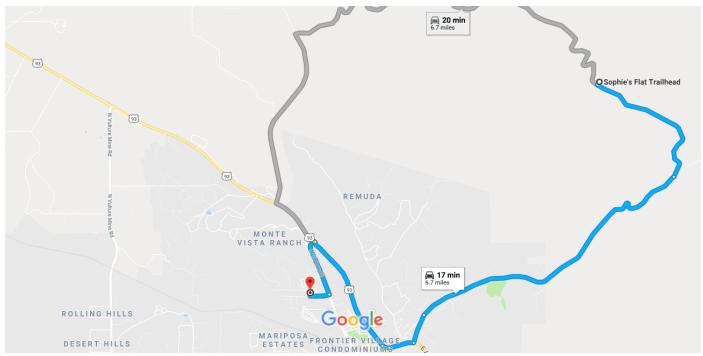


Attachment 1 Map to Local Emergency Hospital

Google Maps

Sophie's Flat Trailhead, Wickenburg, AZ to Wickenburg Community Hospital

Drive 6.7 miles, 17 min



Map data ©2018 Google 2000 ft ∟_____

387 ft

Sophie's Flat Trailhead

Wickenburg, AZ 85390

Take Constellation Rd to E Center/E Wickenburg Way in Wickenburg

			13 min (4.5 mi)		
1	1.	Head southeast on Blue Tank Rd toward Constellation Rd	1.4 mi		
7	2.	Slight right onto Constellation Rd			
5	3.	Slight left onto El Recreo Dr	2.9 mi		
			0.3 mi		
Take US-93 and N Tegner St to Rose Ln 4 min (2.0 mi)					
Ļ	4.	Turn right onto E Center/E Wickenburg Way			
7	5.	Slight right toward US-93	——————————————————————————————————————		

1 of 2 3/4/18, 4:34 PM

1	6.	Continue straight onto US-93	11 mi
Q	7.	At the traffic circle, take the 2nd exit onto N Tegner St	1.11111
			0.6 mi
Γ	8.	Turn right onto Rose Ln i Destination will be on the right	
			49 s (0.2 mi)

Wickenburg Community Hospital

520 Rose Ln, Wickenburg, AZ 85390

These directions are for planning purposes only. You may find that construction projects, traffic, weather, or other events may cause conditions to differ from the map results, and you should plan your route accordingly. You must obey all signs or notices regarding your route.

2 of 2 3/4/18, 4:34 PM